

Existing view looking southeast from Dennery Road See Figure 4.1-1 for viewpoint location







Visual simulation of the Proposed Project See Figure 4.1-1 for viewpoint location







Existing view looking west from Topsail Drive and Dennery Road See Figure 4.1-1 for viewpoint location







Visual simulation of the Proposed Project See Figure 4.1-1 for viewpoint location





Existing view looking north from the north side of Vista Pacifica Community Park See Figure 4.1-1 for viewpoint location








Visual simulation of the Proposed Project See Figure 4.1-1 for viewpoint location






Existing view looking south from Heritage Road See Figure 4.1-1 for viewpoint location







Visual simulation of the Proposed Project See Figure 4.1-1 for viewpoint location





Existing view to the east-southeast from an open space area within the Otay River Valley See Figure 4.1-1 for viewpoint location







Visual simulation of the Proposed Project See Figure 4.1-1 for viewpoint location








Existing view looking south from Main Street at Heritage Road See Figure 4.1-1 for viewpoint locations







Visual simulation of the Proposed Project See Figure 4.1-1 for viewpoint locations







Existing view looking south from Harvest Road at Lonestar Road See Figure 4.1-1 for viewpoint location







Visual simulation of the Proposed Project See Figure 4.1-1 for viewpoint location



