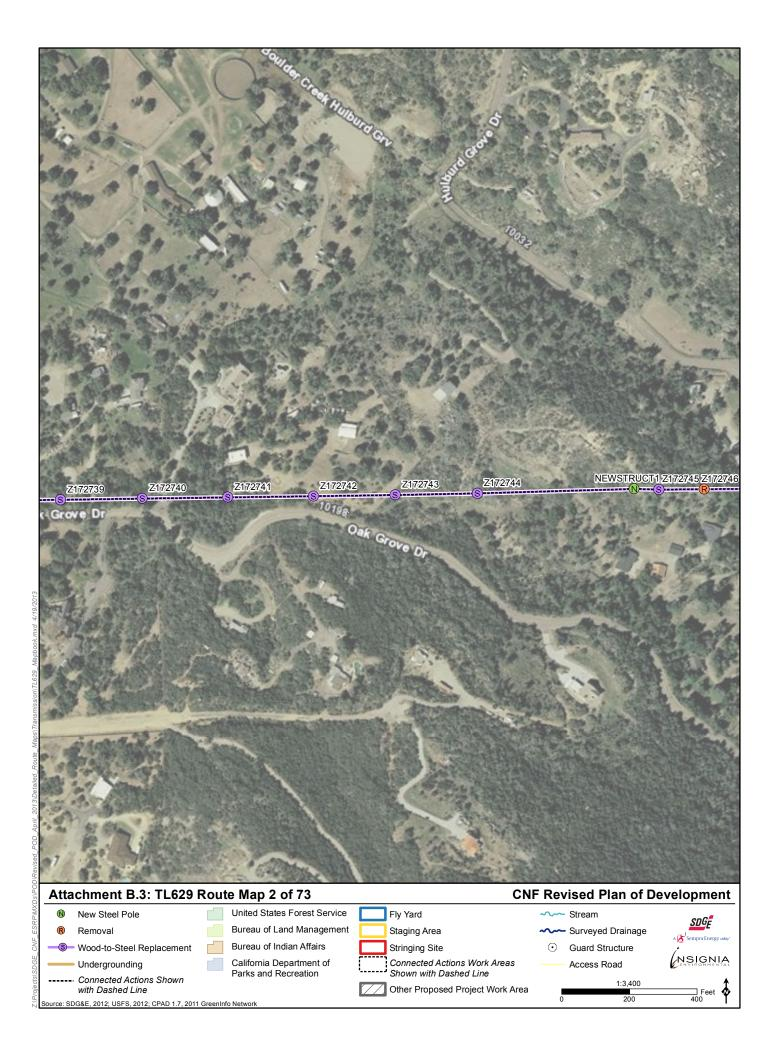
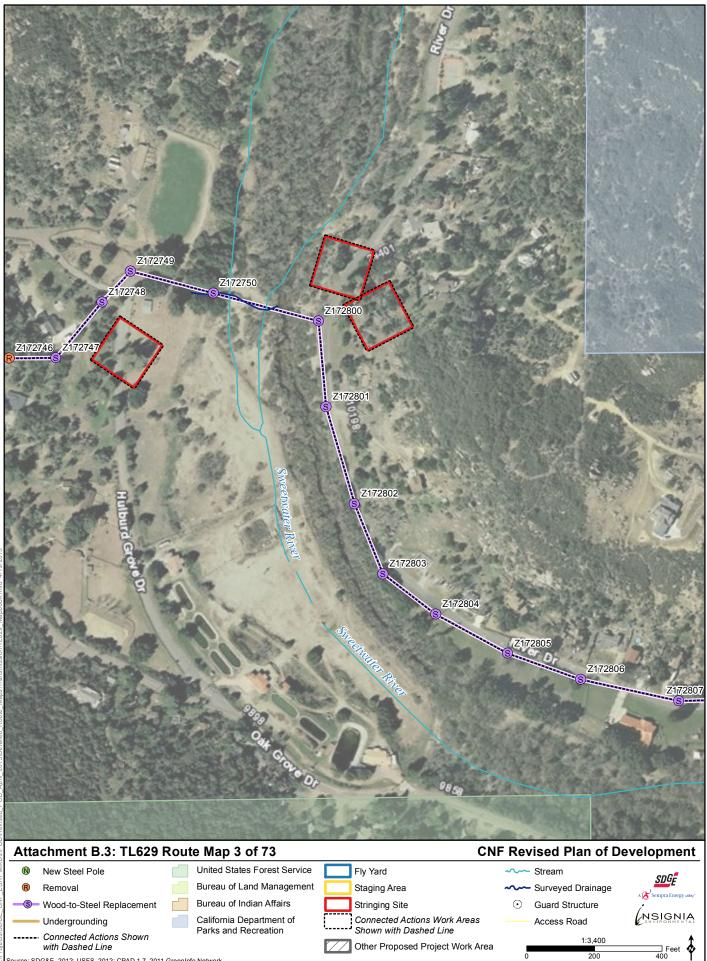


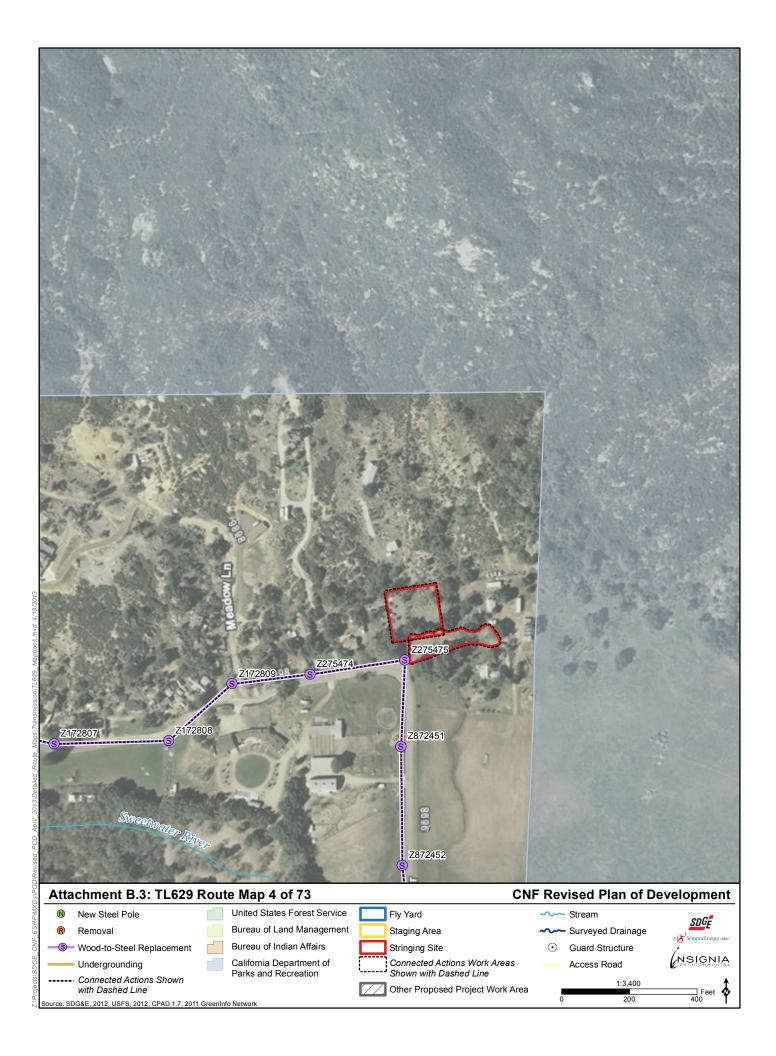
200

rce: SDG&E, 2012; USFS, 2012; CPAD 1.7, 2011 GreenInfo Network





rce: SDG&E, 2012; USFS, 2012; CPAD 1.7, 2011 GreenInfo Network







Wood-to-Steel Replacement

Undergrounding

Connected Actions Shown with Dashed Line

ce: SDG&E, 2012; USFS, 2012; CPAD 1.7, 2011 GreenInfo Network

Bureau of Land Management

Bureau of Indian Affairs

California Department of

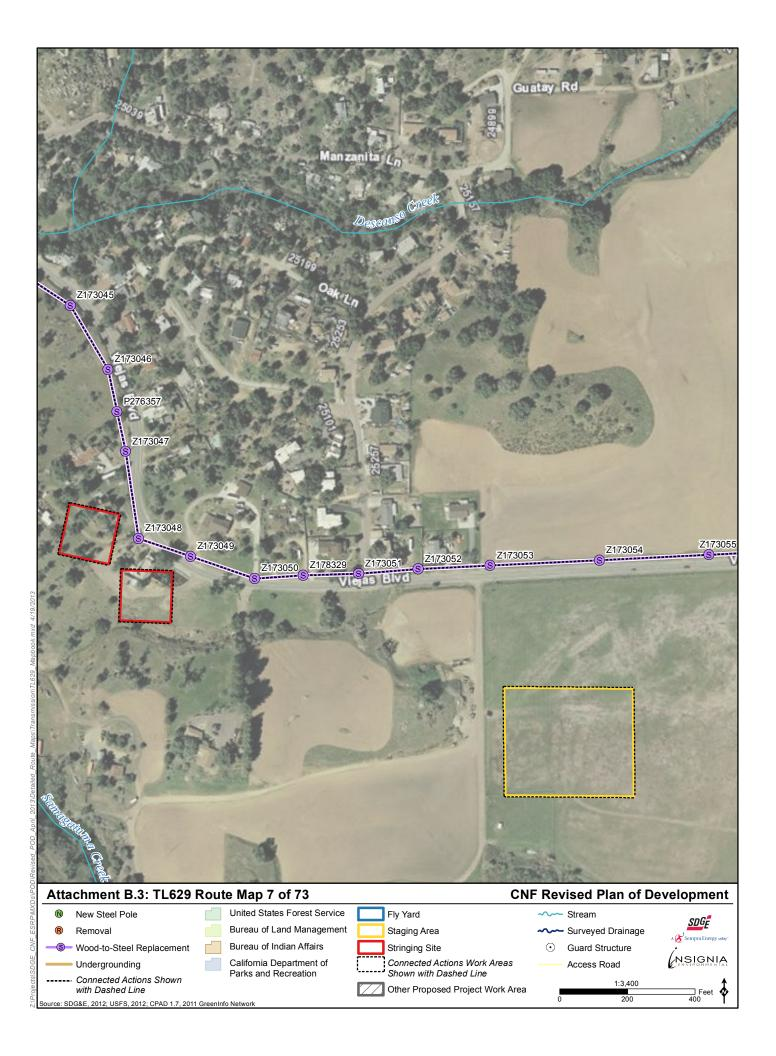
Parks and Recreation

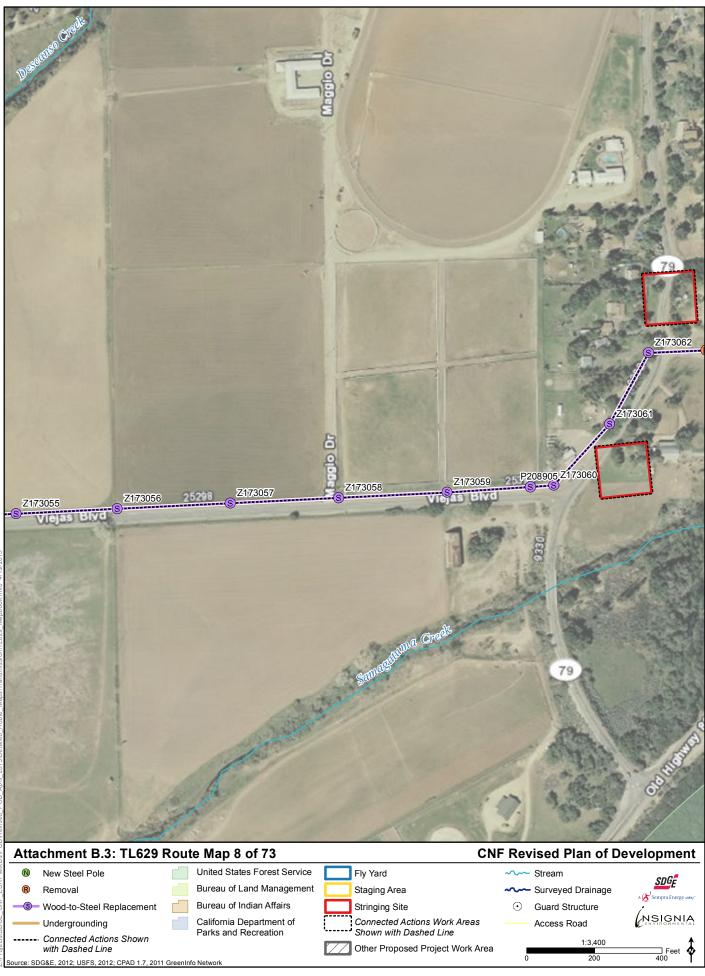
Stringing Site

Connected Actions Work Areas Shown with Dashed Line


Other Proposed Project Work Area

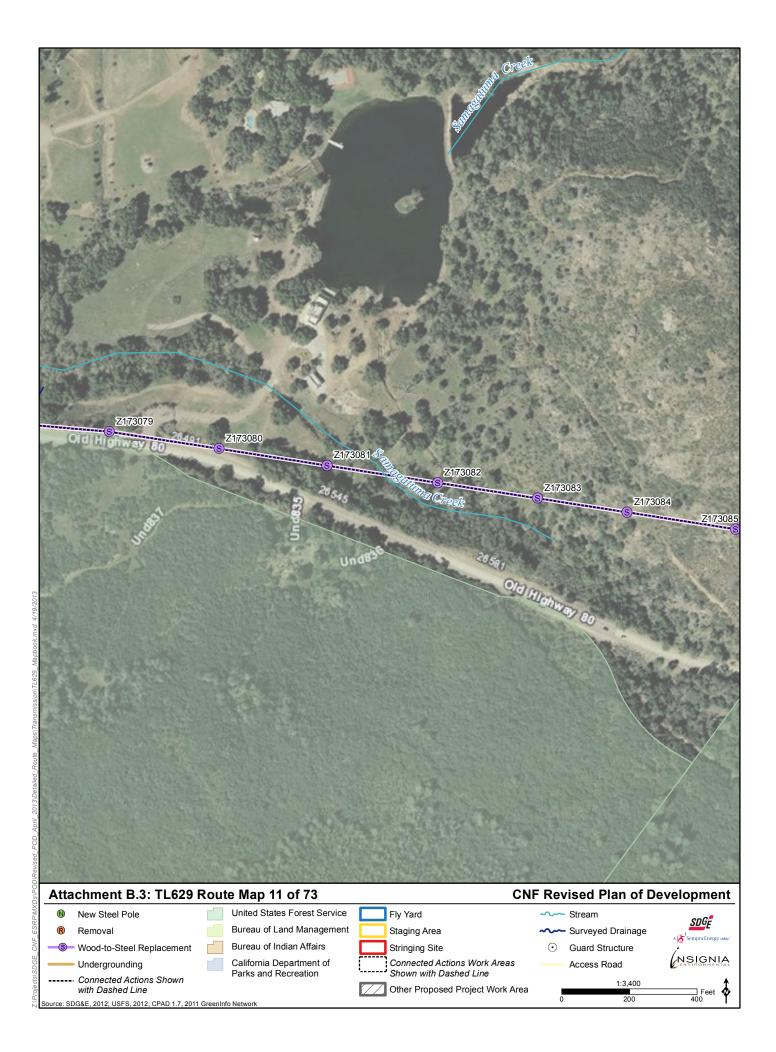
----- Stream SDGE A 🎸 Sempra Energy \odot Guard Structure Access Road 1:3,400 Feet 400 200

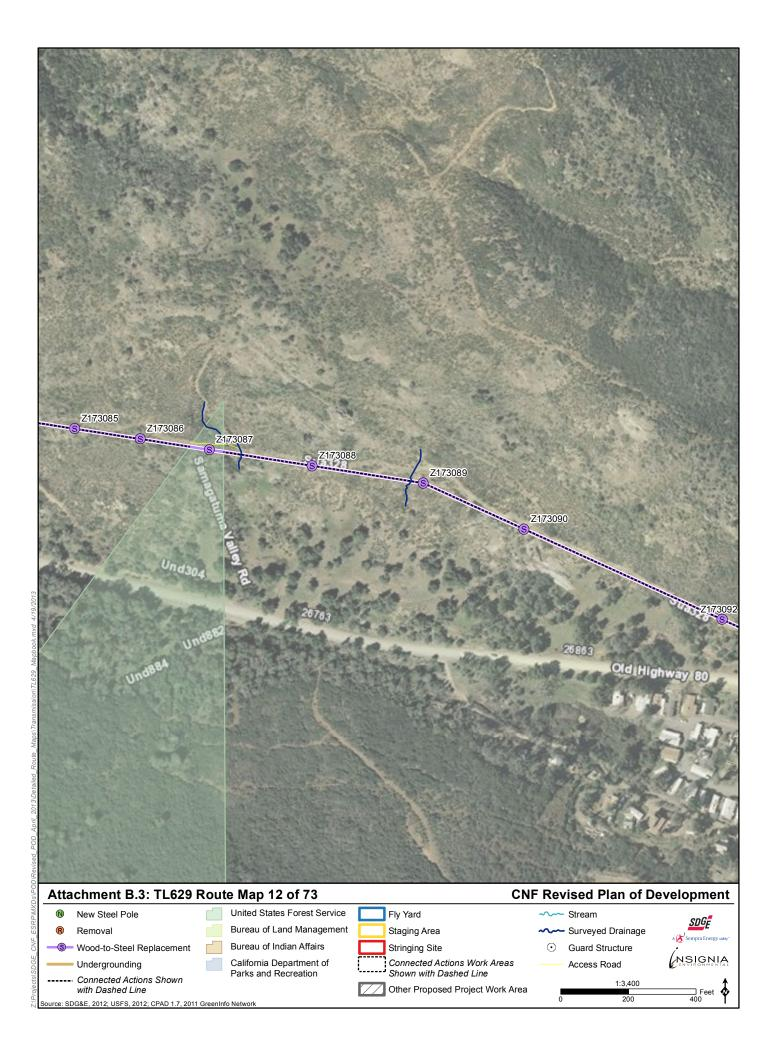




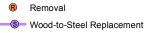












Undergrounding Connected Actions Shown Bureau of Indian Affairs California Department of Parks and Recreation

Bureau of Land Management

Fly Yard Staging Area Stringing Site Connected Actions Work Areas Shown with Dashed Line

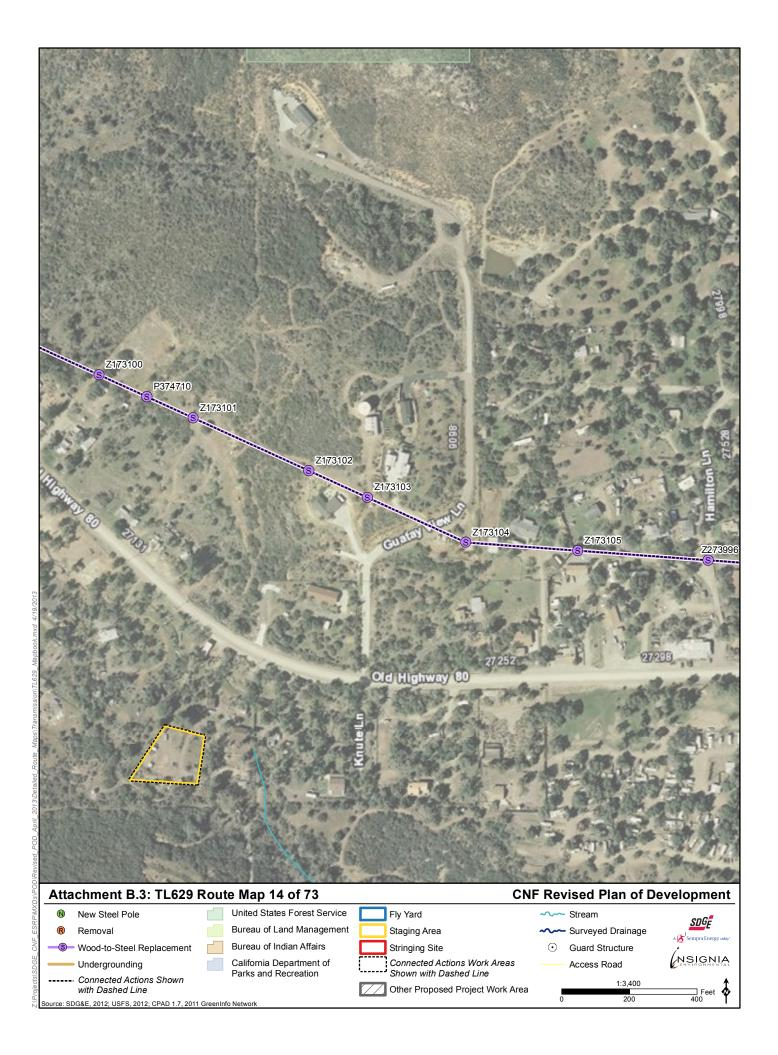
Other Proposed Project Work Area

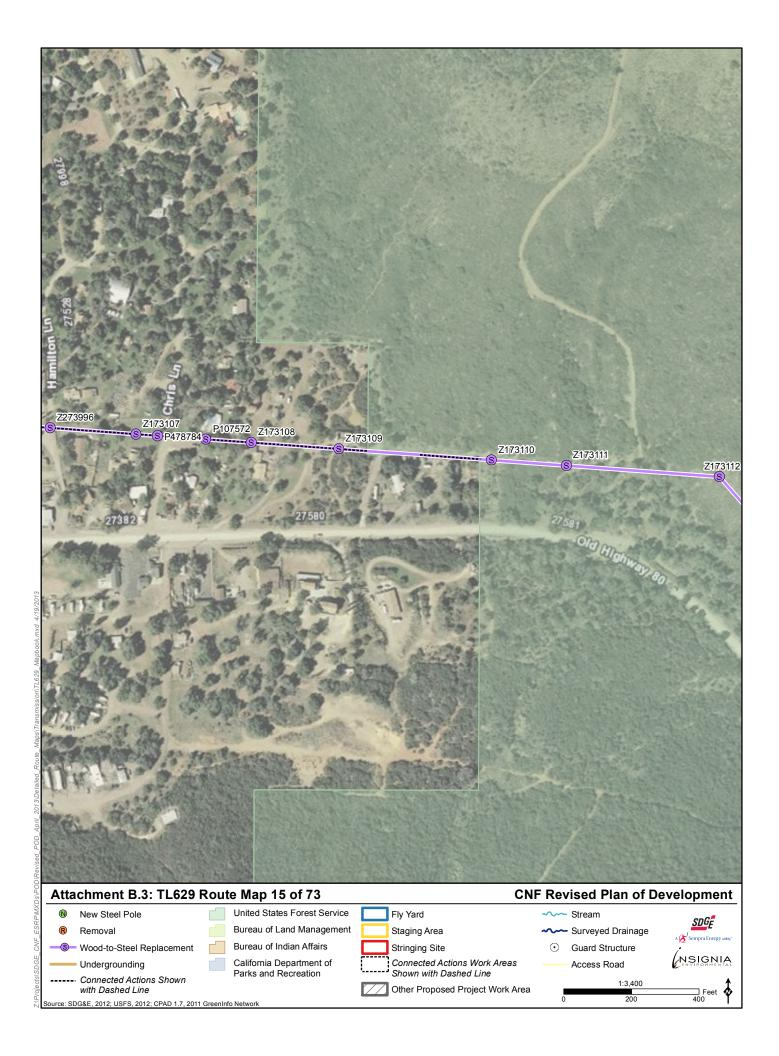
----- Stream SDGE - Surveyed Drainage A & Sempra Energy usik \odot Guard Structure Access Road 1:3,400

200

Feet 400

with Dashed Line ce: SDG&E, 2012; USFS, 2012; CPAD 1.7, 2011 GreenInfo Network









R	Removal
S	Wood-to-Steel Replacement

Undergrounding

with Dashed Line

Connected Actions Shown

rce: SDG&E, 2012; USFS, 2012; CPAD 1.7, 2011 GreenInfo Network

Bureau of Indian Affairs Γ California Department of Parks and Recreation

Staging Area Stringing Site

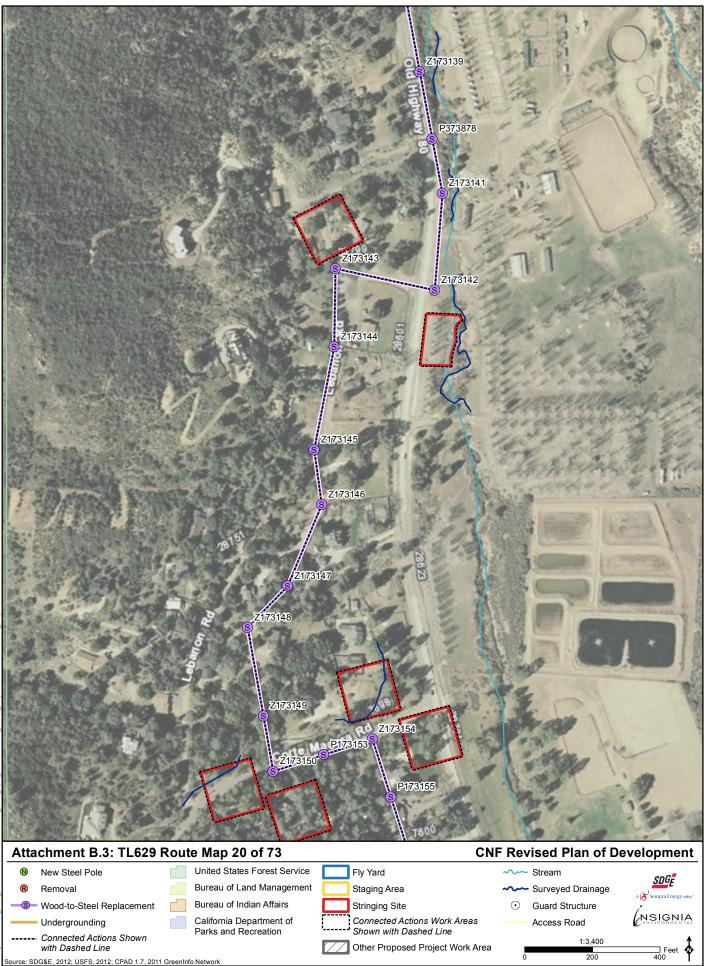
Connected Actions Work Areas Shown with Dashed Line

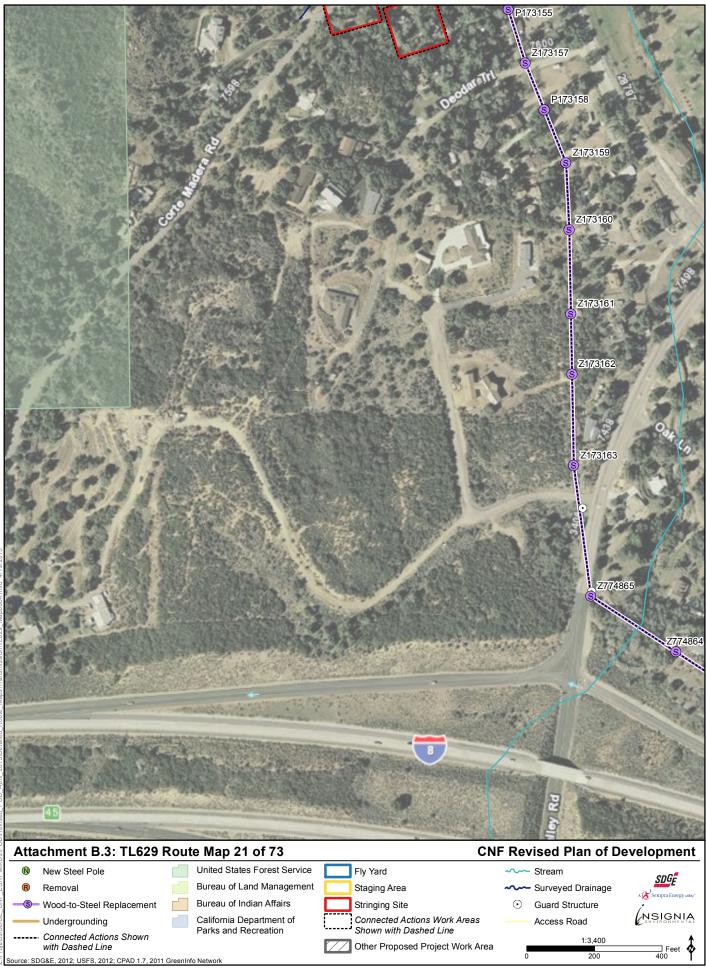
Other Proposed Project Work Area

A 🎸 Sempra Energy usite • Guard Structure Access Road 1:3,400 Feet 400 0 200









	74864			and a		74860 ZZT S		ZZ7632
		and a second				A CONTRACTOR	(10) and	
Att	achment B.3: TL629 F	Rout	e Map 22 of 73		CM	VF Rev	vised Plan of De	evelopment
	New Steel Pole		United States Forest Service		Fly Yard		Stream	
R	Removal		Bureau of Land Management	-			 Stream Surveyed Drainage 	<u>SDG</u> E
			Bureau of Indian Affairs	⊨	Staging Area			A 🏑 Sempra Energy utility"
(S) 📃 آڏ								
, T	 Wood-to-Steel Replacement Undergrounding 		California Department of	<u> </u>	Stringing Site Connected Actions Work Areas	\odot	Guard Structure Access Road	

ng g ------ Connected Actions Shown with Dashed Line

Source: SDG&E, 2012; USFS, 2012; CPAD 1.7, 2011 GreenInfo Network

Parks and Recreation



1:3,400

200

0

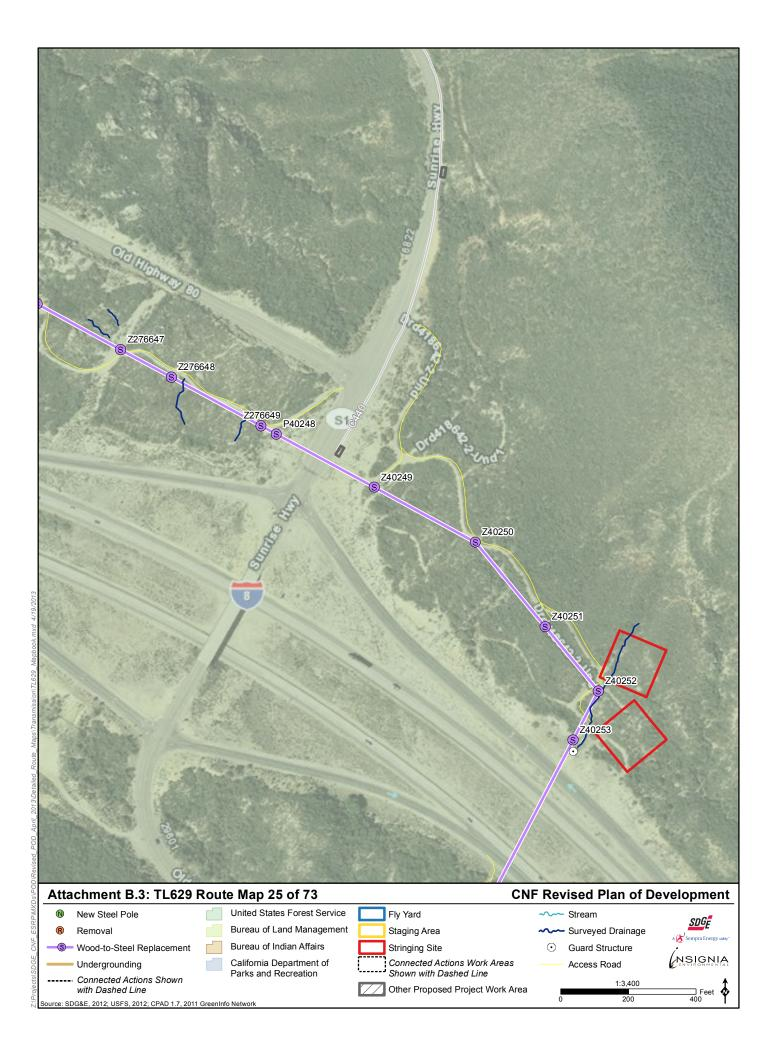
Feet 400

¢

	C Other Proposed	Project	Work Area
--	------------------	---------	-----------









Other Proposed Project Work Area

1:3,400

200

Ō

Feet 400

Parks and Recreation

Connected Actions Shown

rce: SDG&E, 2012; USFS, 2012; CPAD 1.7, 2011 GreenInfo Network

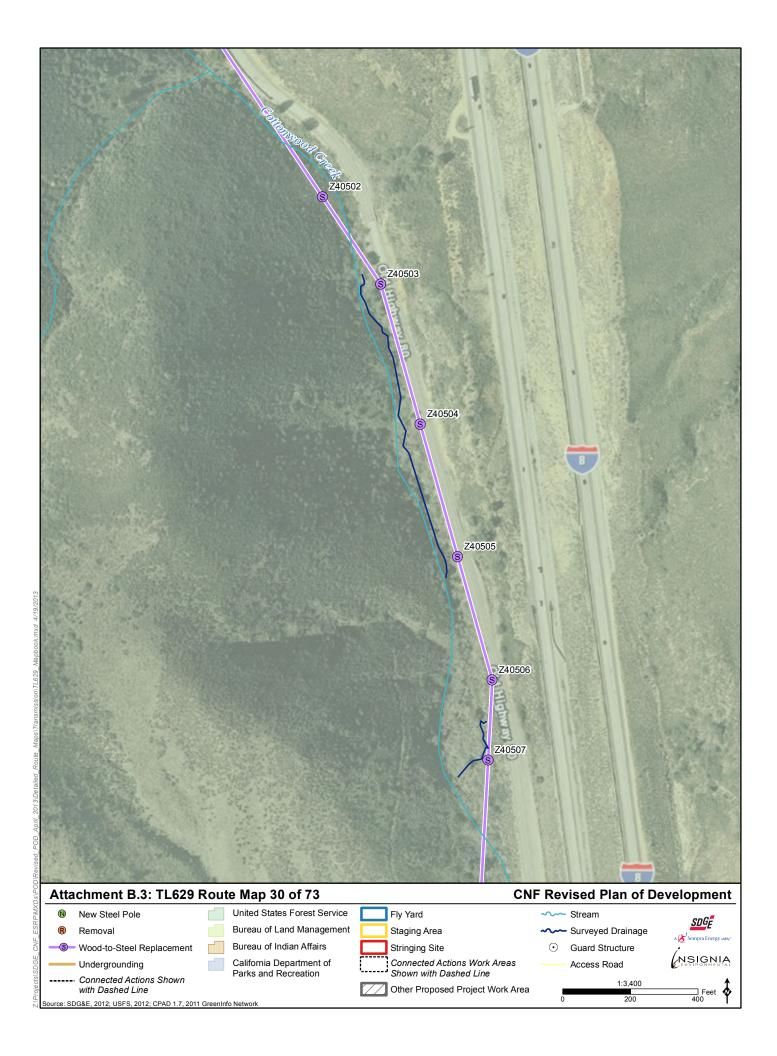
with Dashed Line





:\Projects\SDGE_CNF_ESRPWXDs\POD\Revised_POD_April_2013\Detailed_Route_Maps\Transmission\TL629_Mapbook my

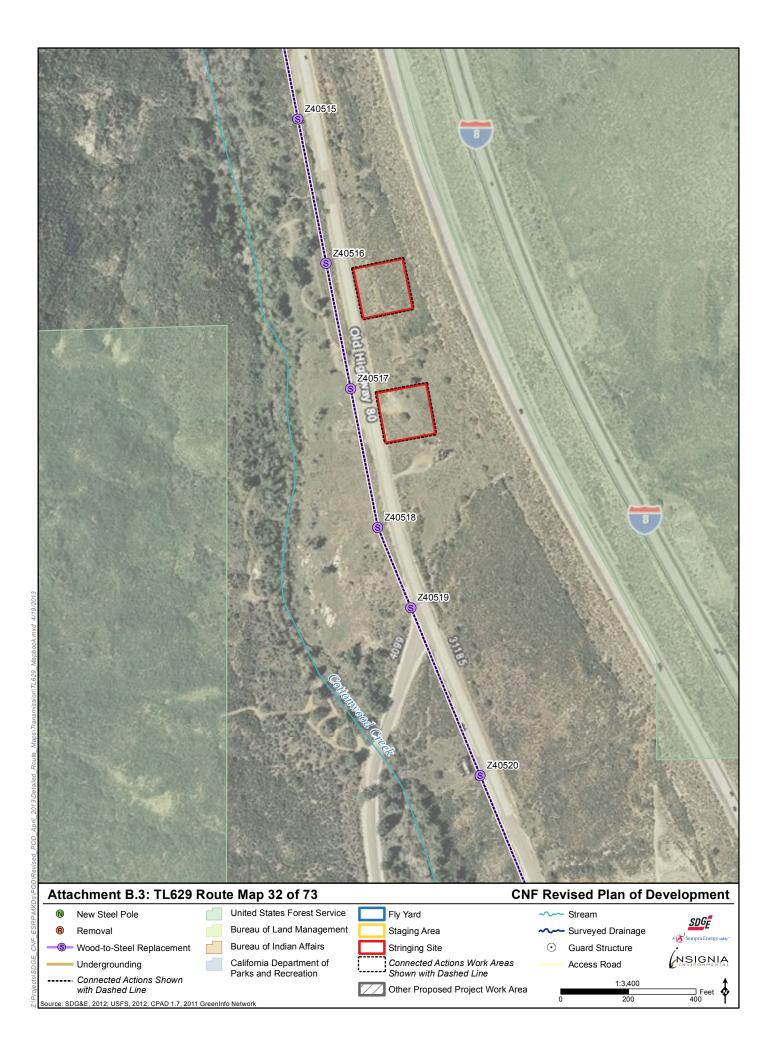






ō

rce: SDG&E, 2012; USFS, 2012; CPAD 1.7, 2011 GreenInfo Network



Contract of the second s		Z40522 Z40523 Z40524 Z40525 Z40525 Z40525 Z40525				
Attachment B.3: TL629 Route Map 33 of 73 CNF Revised Plan of Development						
New Steel Pole	United States Forest Service	Fly Yard	Stream			
Removal	Bureau of Land Management	Staging Area				
Wood-to-Steel Replacement	Bureau of Indian Affairs	Stringing Site	Guard Structure			
Undergrounding	California Department of	Connected Actions Work Areas	Access Road			
Connected Actions Shown with Dashed Line	Parks and Recreation	Shown with Dashed Line	1:3,400			
	fe Network	Caller Toposed Troject Work Area	Feet 0 200 400			



United States Forest Service New Steel Pole

Removal R

Wood-to-Steel Replacement

Undergrounding

with Dashed Line

Connected Actions Shown

Bureau of Indian Affairs California Department of Parks and Recreation

Fly Yard Bureau of Land Management Staging Area

Stringing Site

Connected Actions Work Areas Shown with Dashed Line

Other Proposed Project Work Area

----- Stream SDGE Surveyed Drainage A 🎸 Sempra Energy 🖽 \odot Guard Structure Access Road 1:3,400

200

Feet 400

ce: SDG&E, 2012; USFS, 2012; CPAD 1.7, 2011 GreenInfo Network



Staging Area

Stringing Site

Connected Actions Work Areas Shown with Dashed Line

Other Proposed Project Work Area

Surveyed Drainage

1:3,400

200

Guard Structure

Access Road

 \odot

A 🔗 Sempra Energy utility

Feet 400

Bureau of Land Management

Bureau of Indian Affairs

California Department of Parks and Recreation

Removal

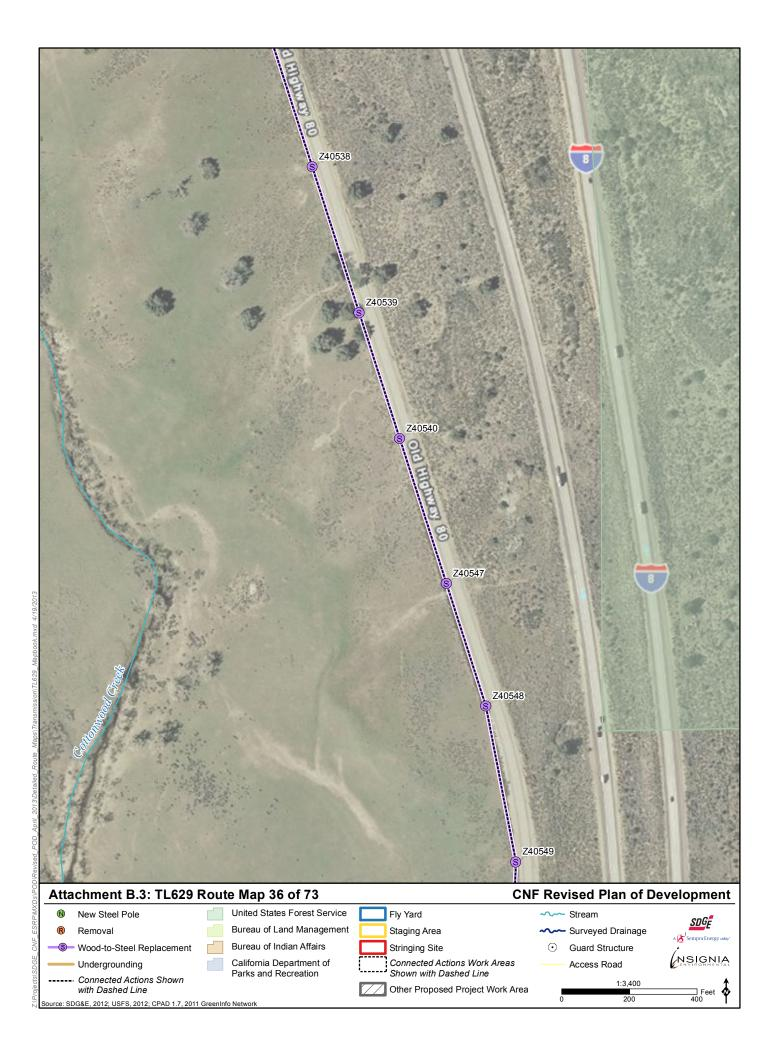
Undergrounding

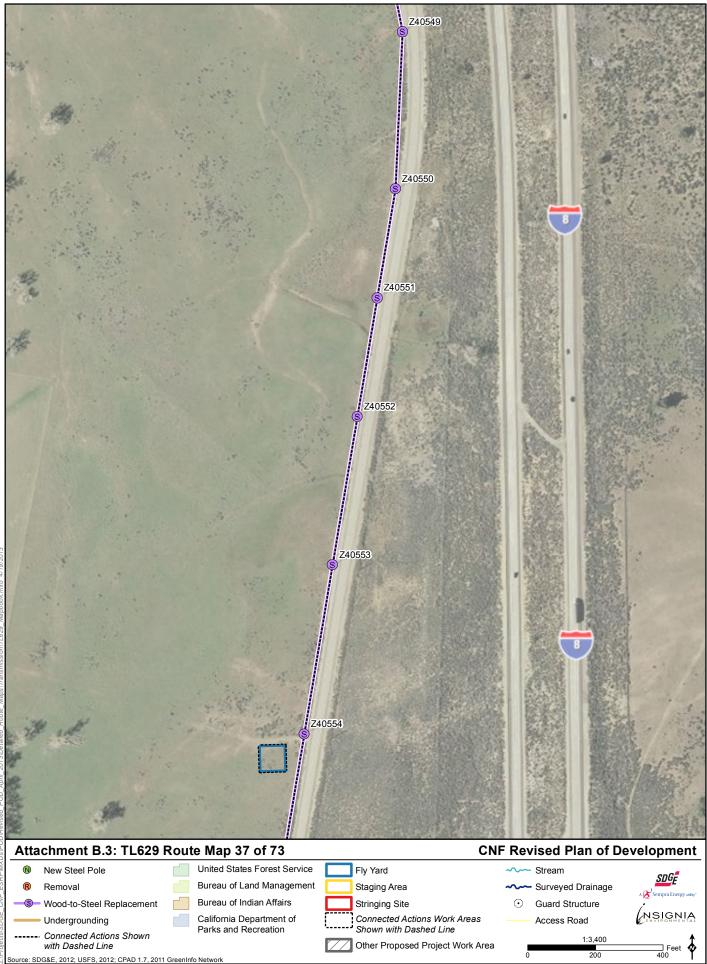
Wood-to-Steel Replacement

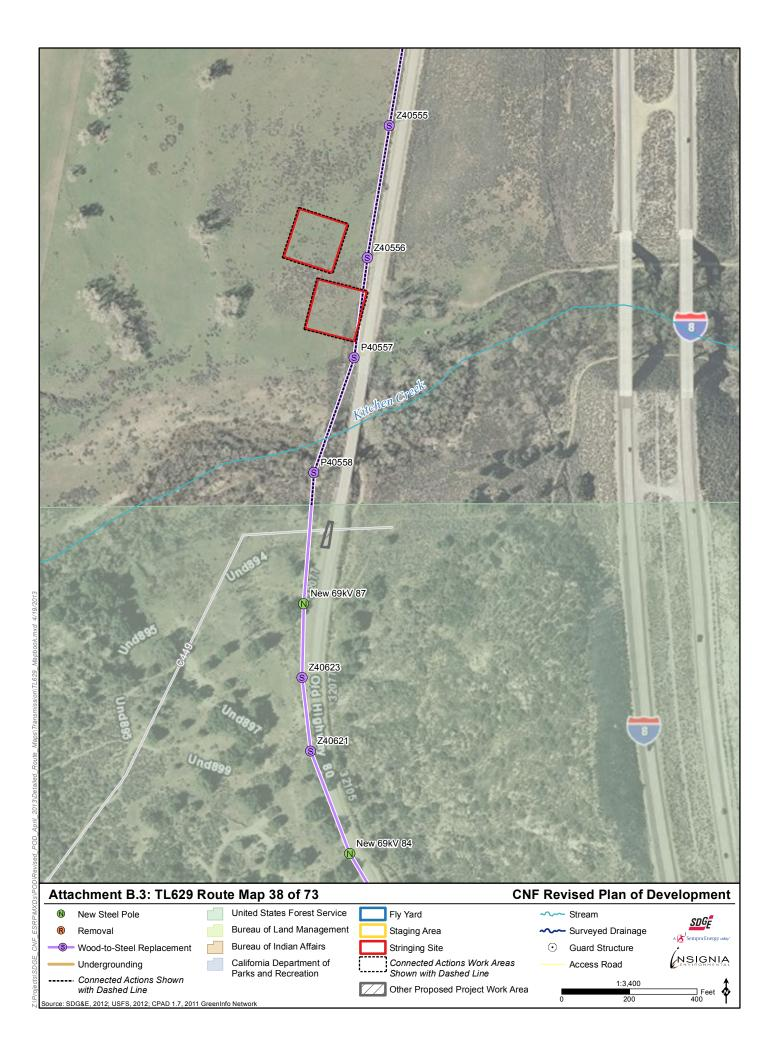
Connected Actions Shown with Dashed Line

ce: SDG&E, 2012; USFS, 2012; CPAD 1.7, 2011 GreenInfo Network

R





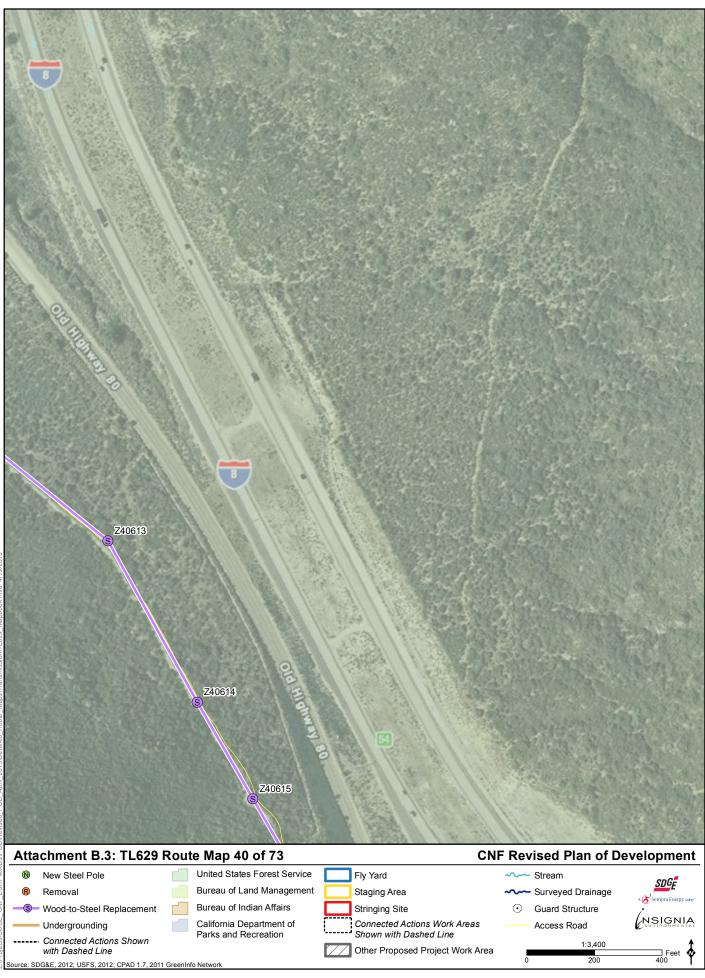




200

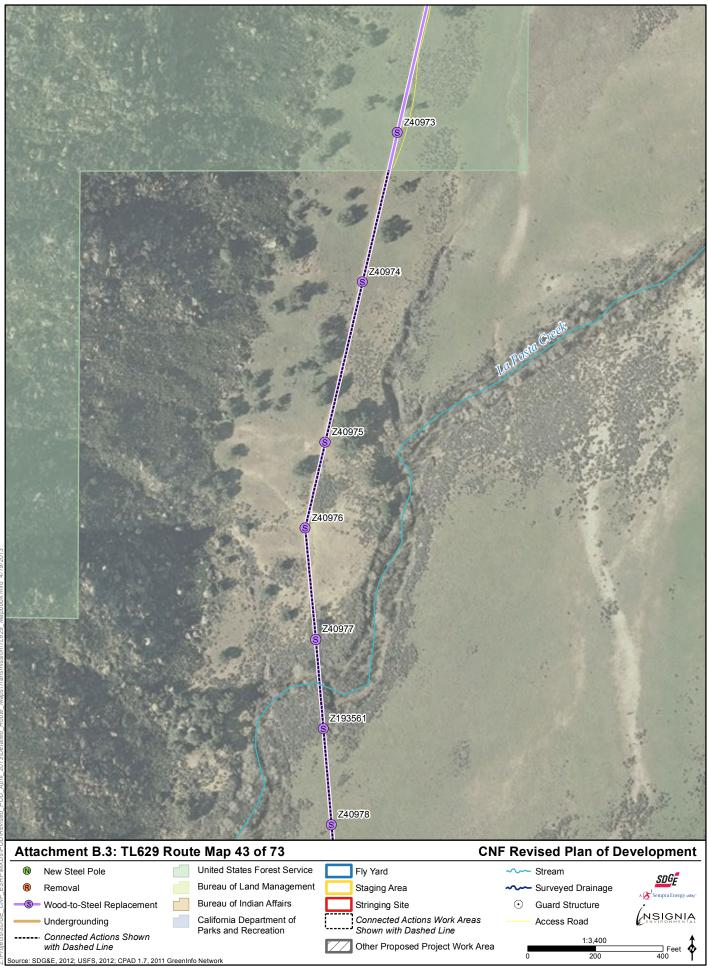
ō

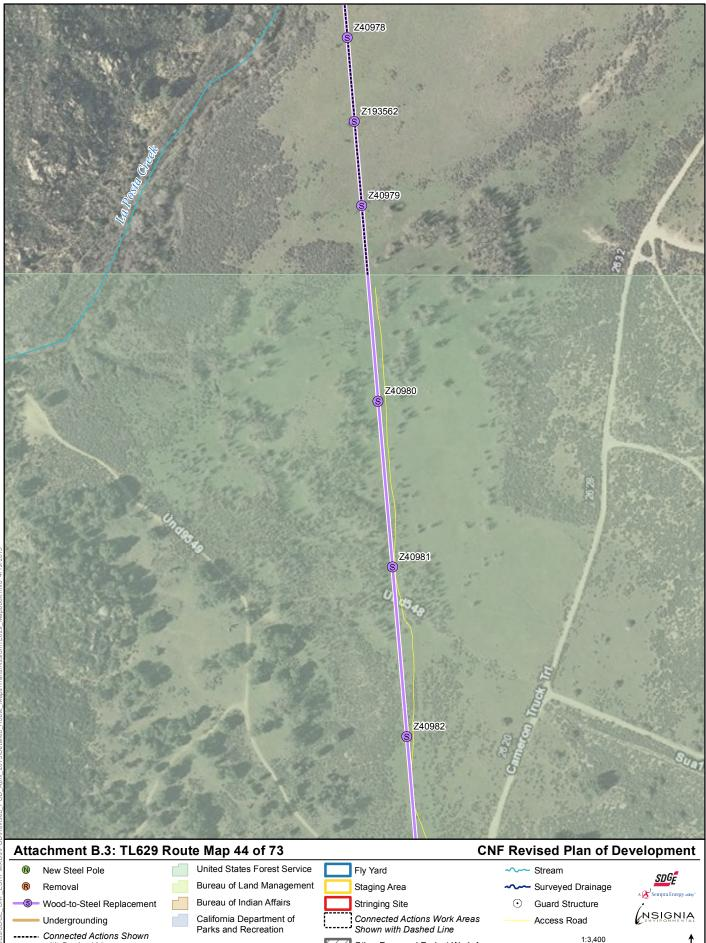
with Dashed Line











Feet 400

200

Connected Actions Shown with Dashed Line



1:3,400

200

ō

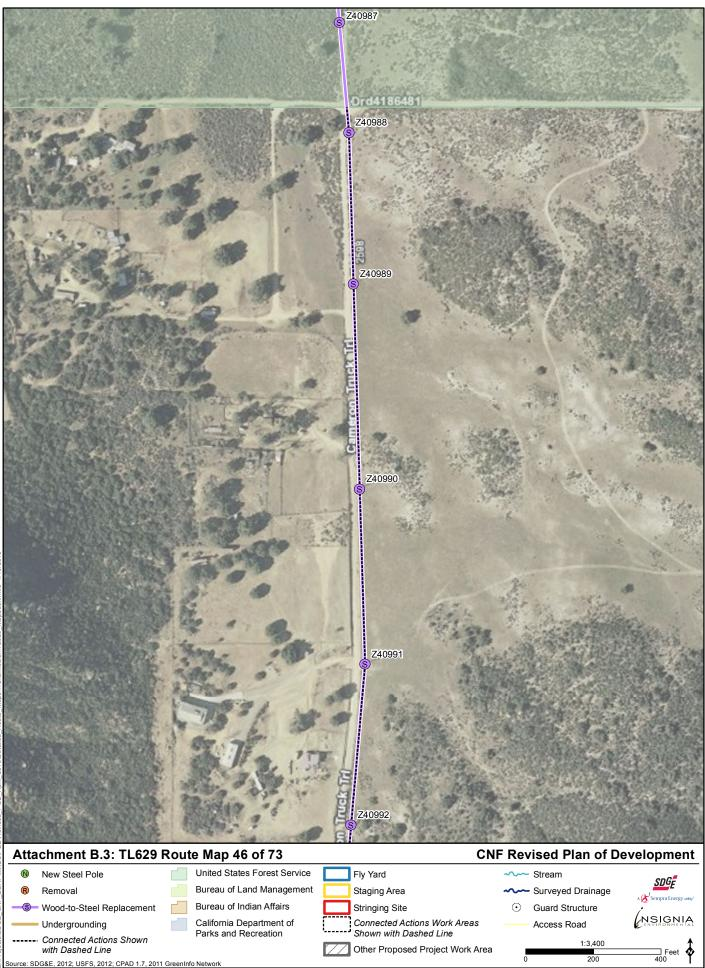
Feet 400

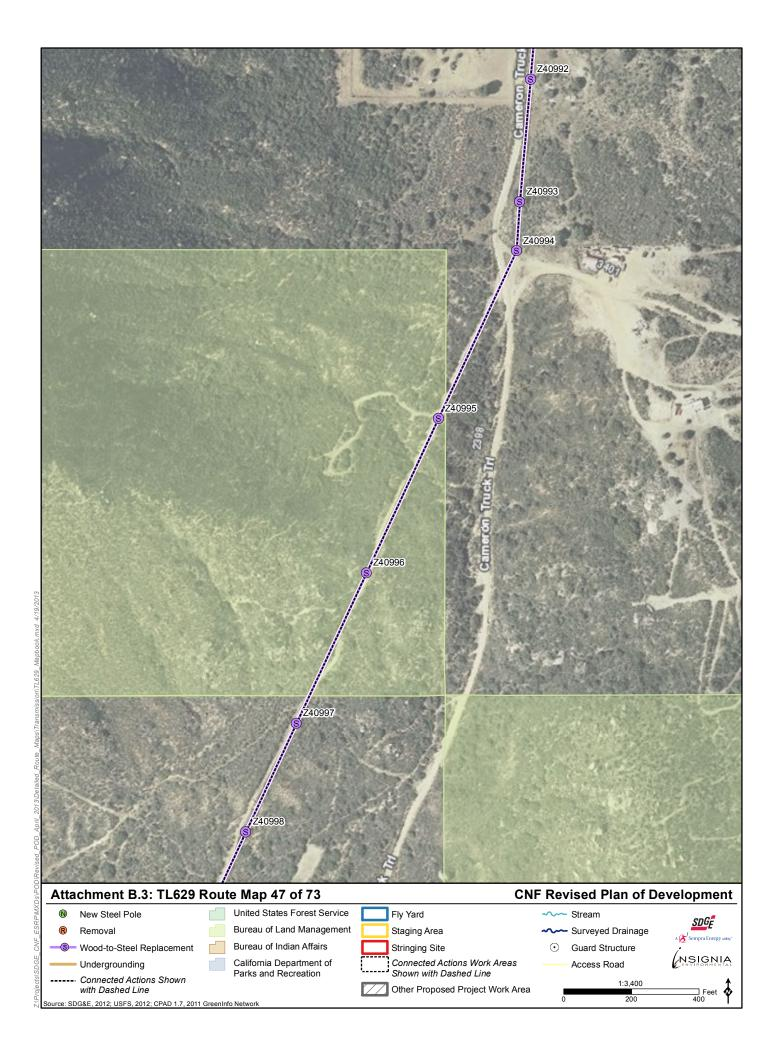
Parks and Recreation

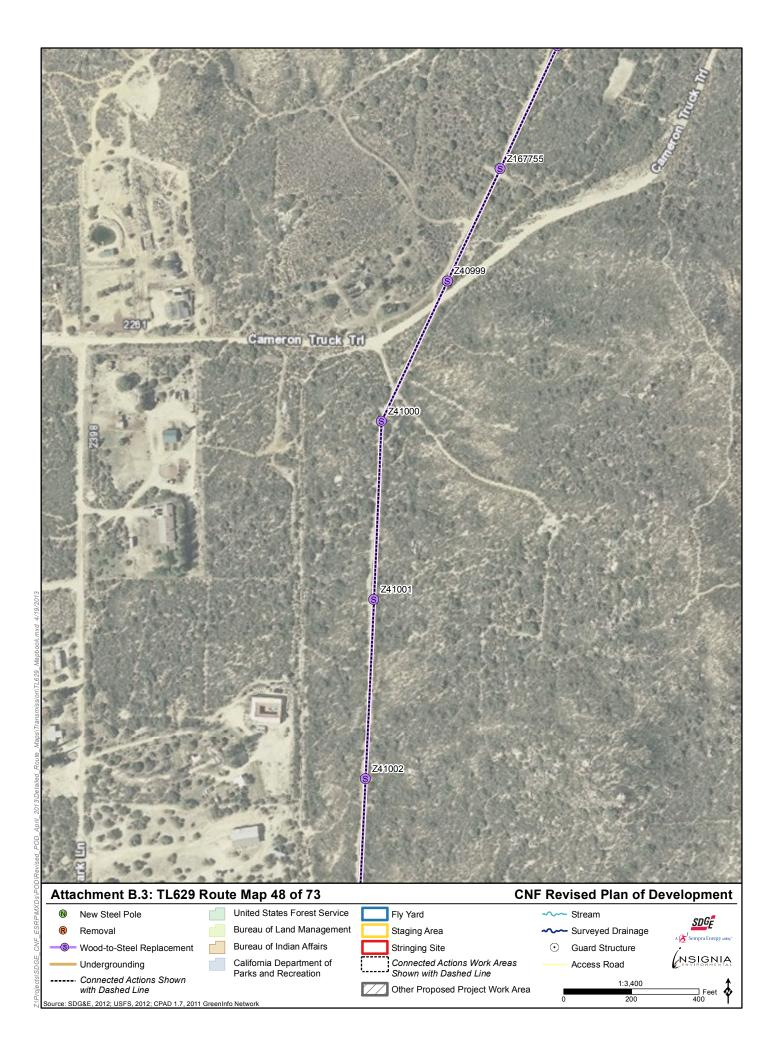
Connected Actions Shown

rce: SDG&E, 2012; USFS, 2012; CPAD 1.7, 2011 GreenInfo Network

with Dashed Line







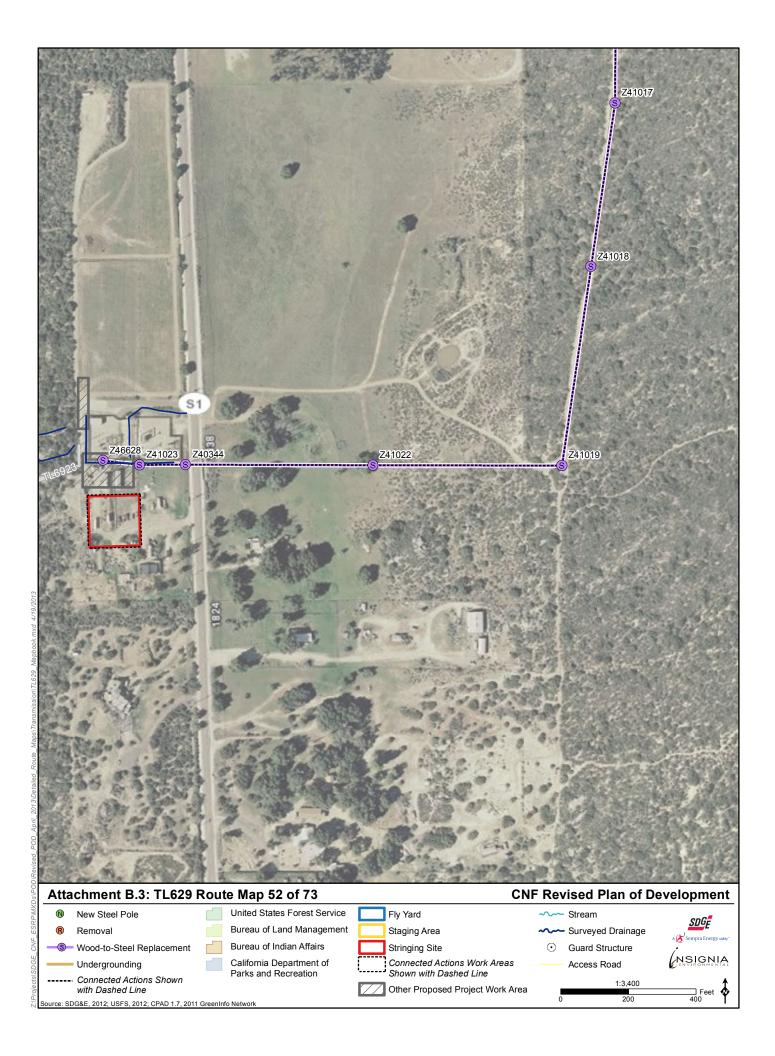
	S ²⁴¹⁰⁰⁷	7	3	
Attachment B.3: TL629 Rou	te Man 49 of 73	CNI	F Revised Plan of D	evelopment
				everopinent
New Steel Pole	United States Forest Service	Fly Yard	Stream	SDGF
🛚 🔞 Removal	Bureau of Land Management	Staging Area	Surveyed Drainage	
	Bureau of Indian Affairs			A 🔗 Sempra Energy utility"
		Stringing Site		
Undergrounding	California Department of	Connected Actions Work Areas	Access Road	
	Parks and Recreation	Shown with Dashed Line	Access Road	ENVIRONMENTAL
Connected Actions Shown	Faiks and Recreation		1:3,400	*
with Dashed Line		Other Proposed Project Work Area		
Source: SDG&E, 2012; USFS, 2012; CPAD 1.7, 2011 Greeni	nfo Network		0 200	Feet \$
USUNC. SUGAL, 2012, USES, 2012, CPAD 1.1, 2011 Green	ING INCLIMUIT			-

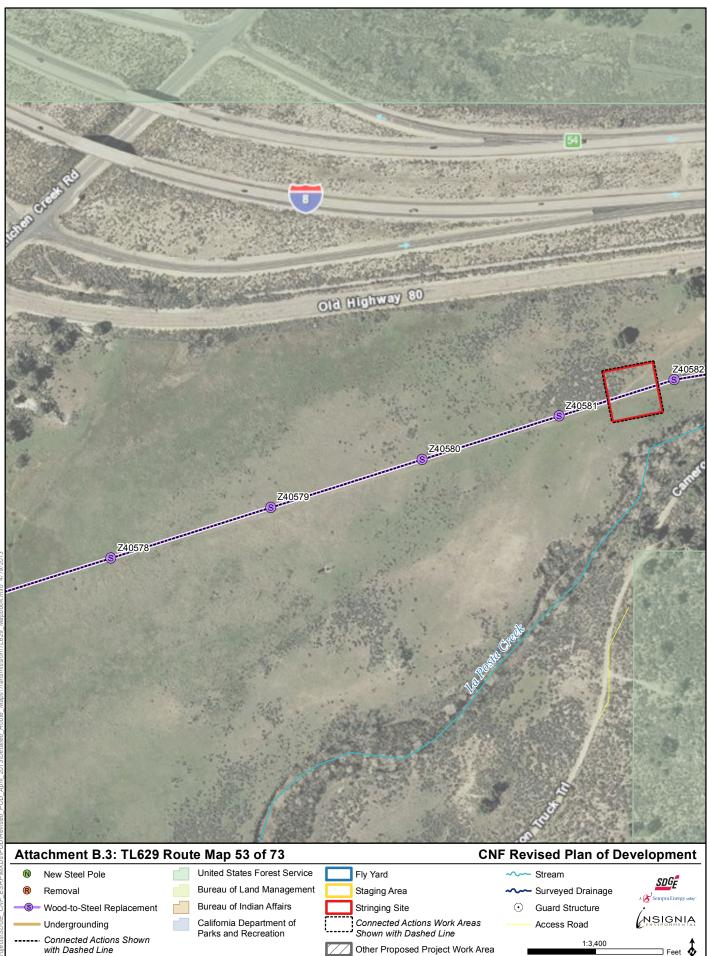


200

ō



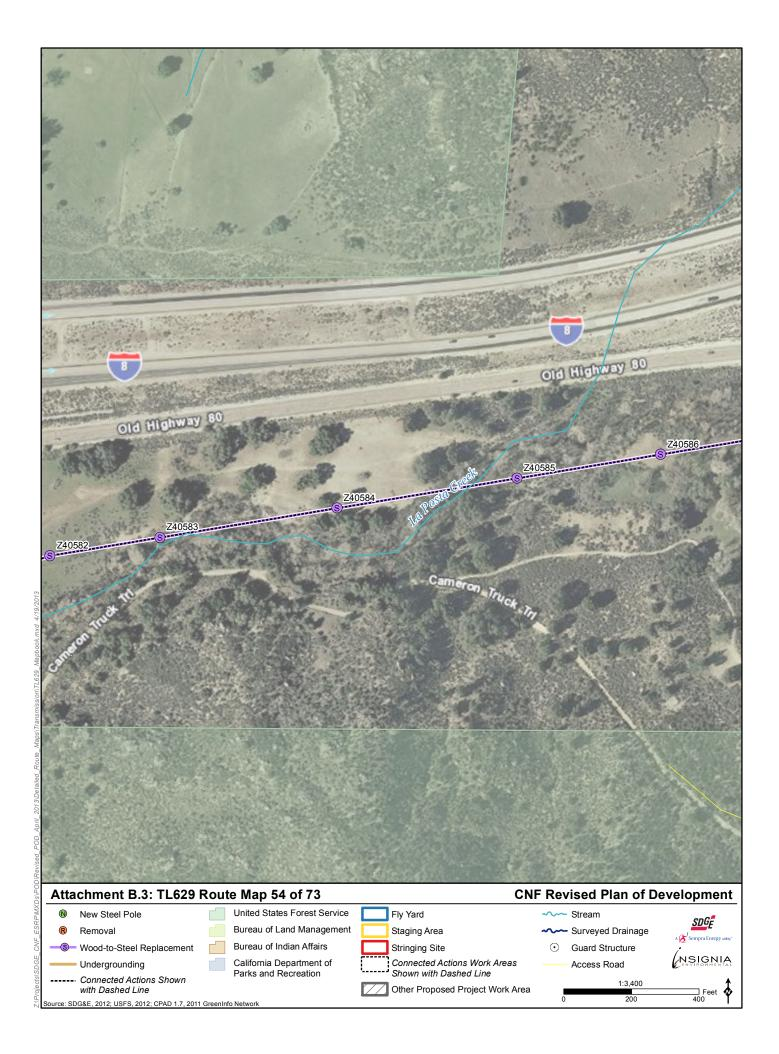





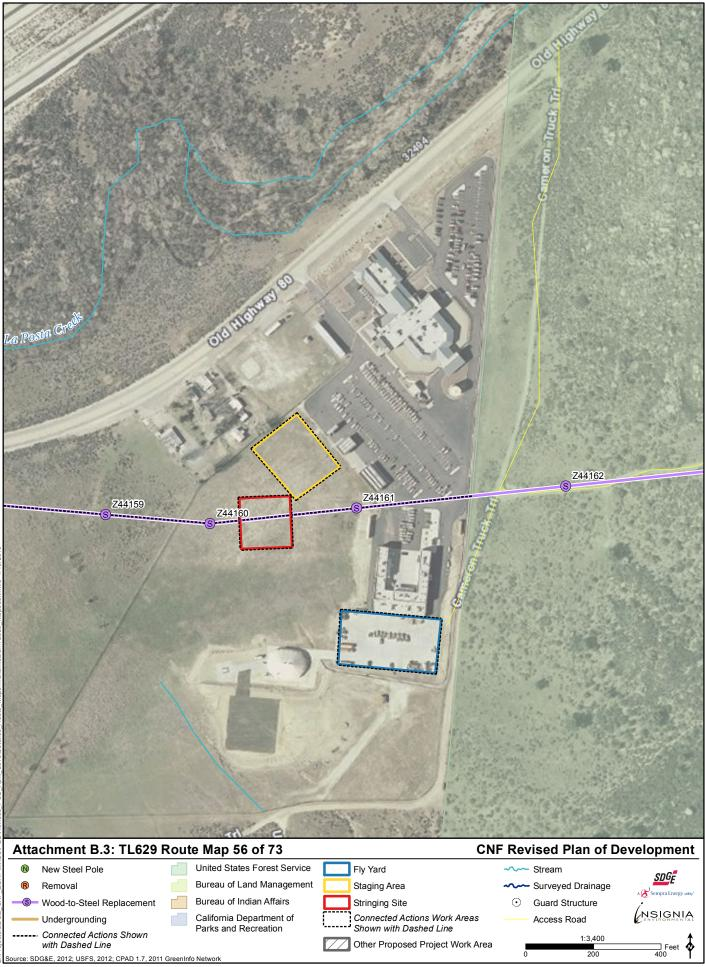
1:3,400

200

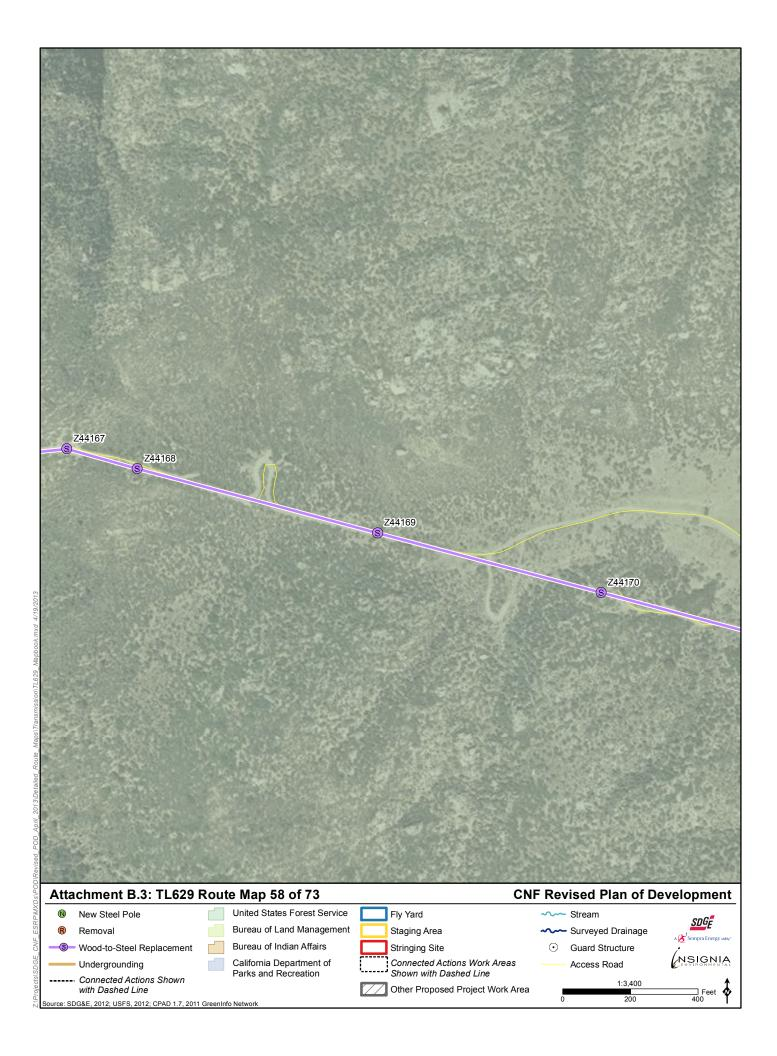
Feet 400

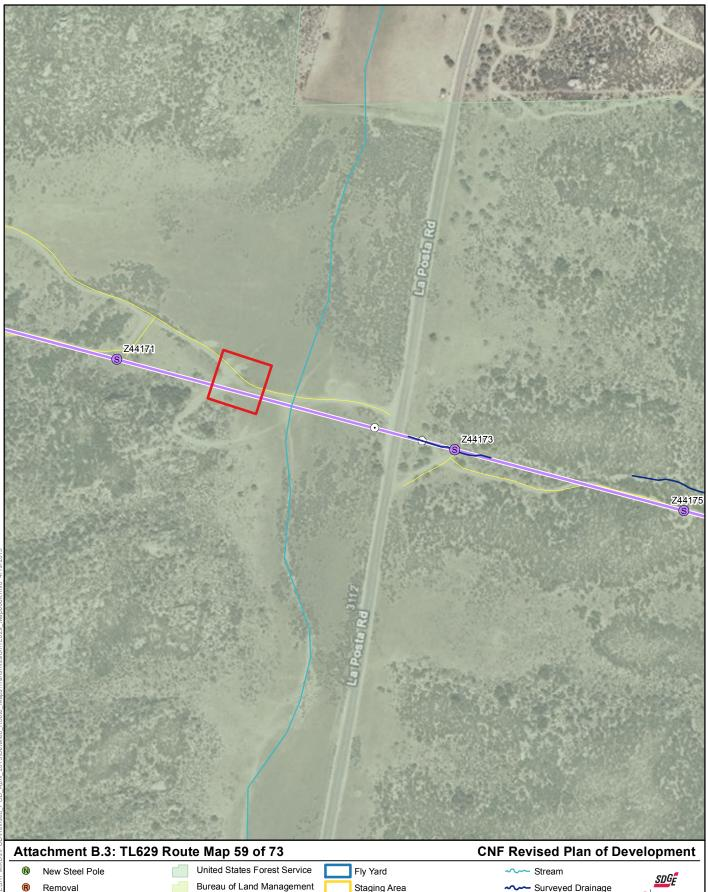












Removal R Wood-to-Steel Replacement S

Undergrounding

California Department of Connected Actions Shown with Dashed Line

Γ

Parks and Recreation

Bureau of Indian Affairs

Staging Area Stringing Site

Connected Actions Work Areas Shown with Dashed Line Other Proposed Project Work Area

SDGE ----- Surveyed Drainage A & Sempra Energy usik \odot Guard Structure Access Road 1:3,400 Feet 400 200

ō

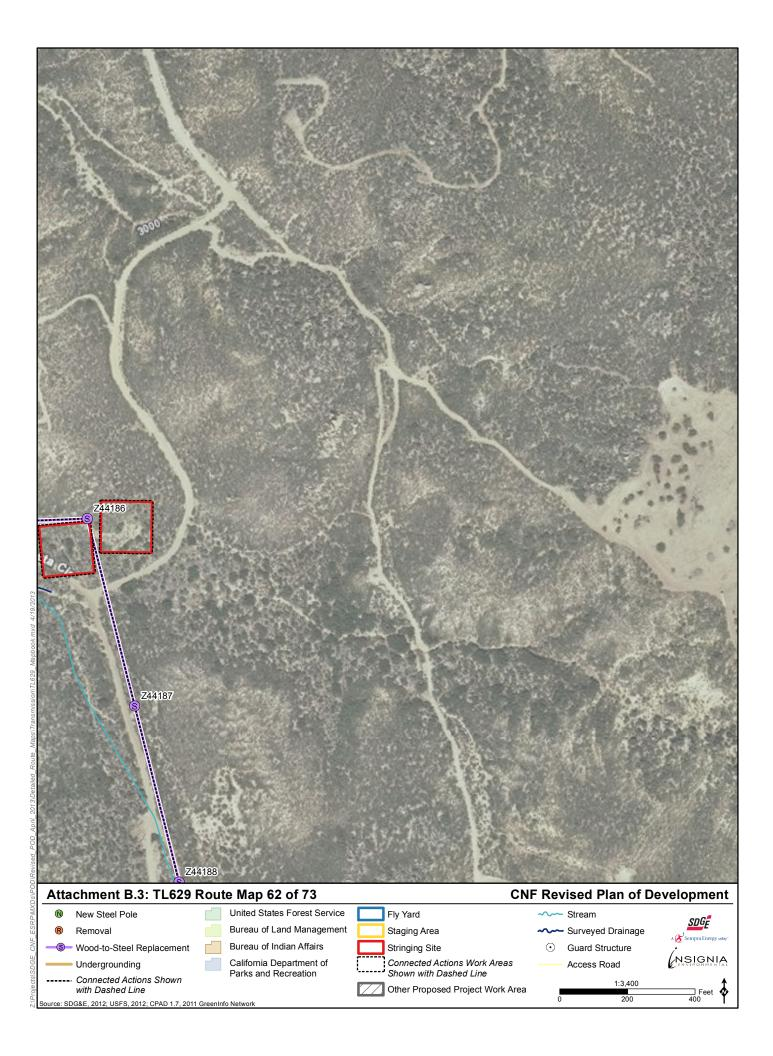


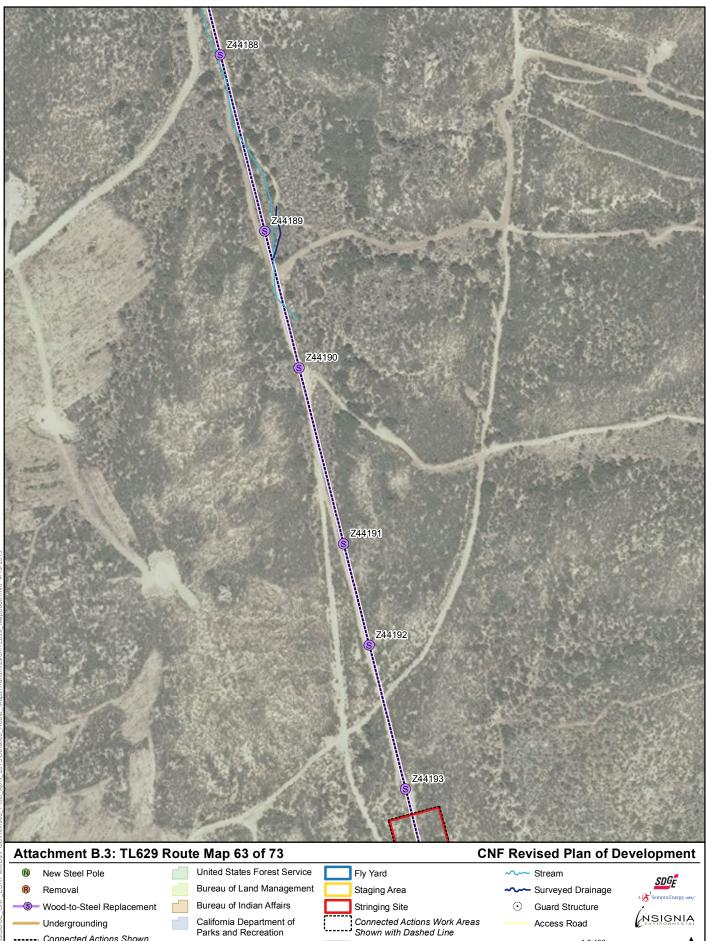
0

200

with Dashed Line rce: SDG&E, 2012; USFS, 2012; CPAD 1.7, 2011 GreenInfo Network







1:3,400

200

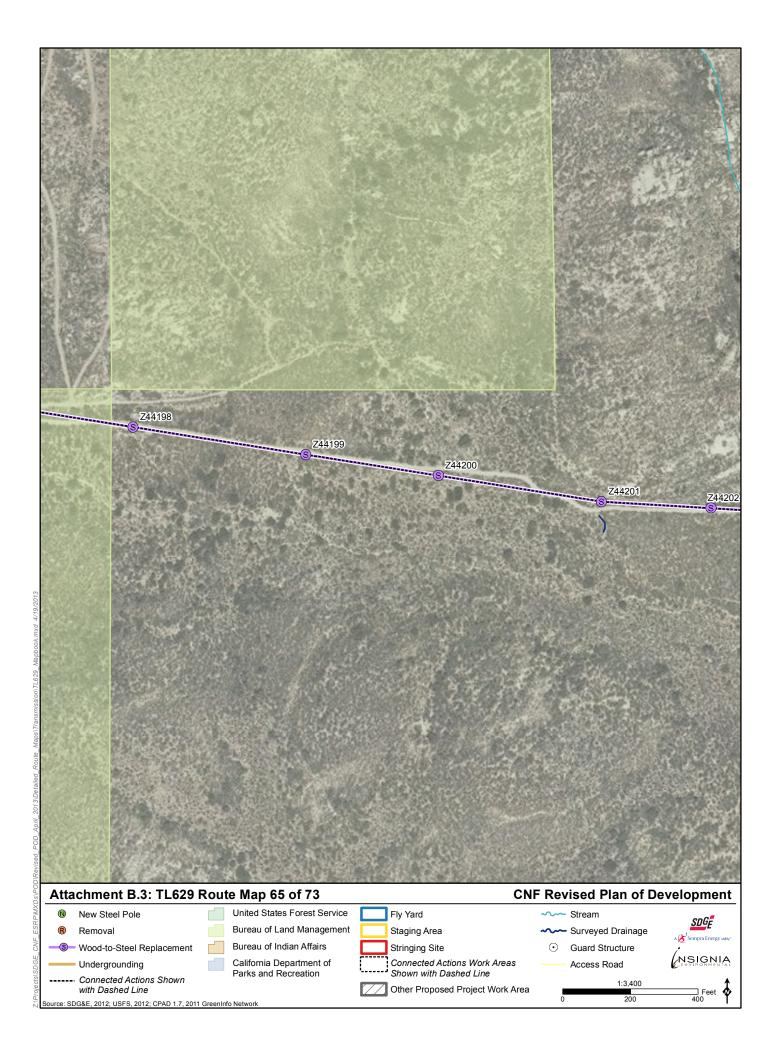
ō

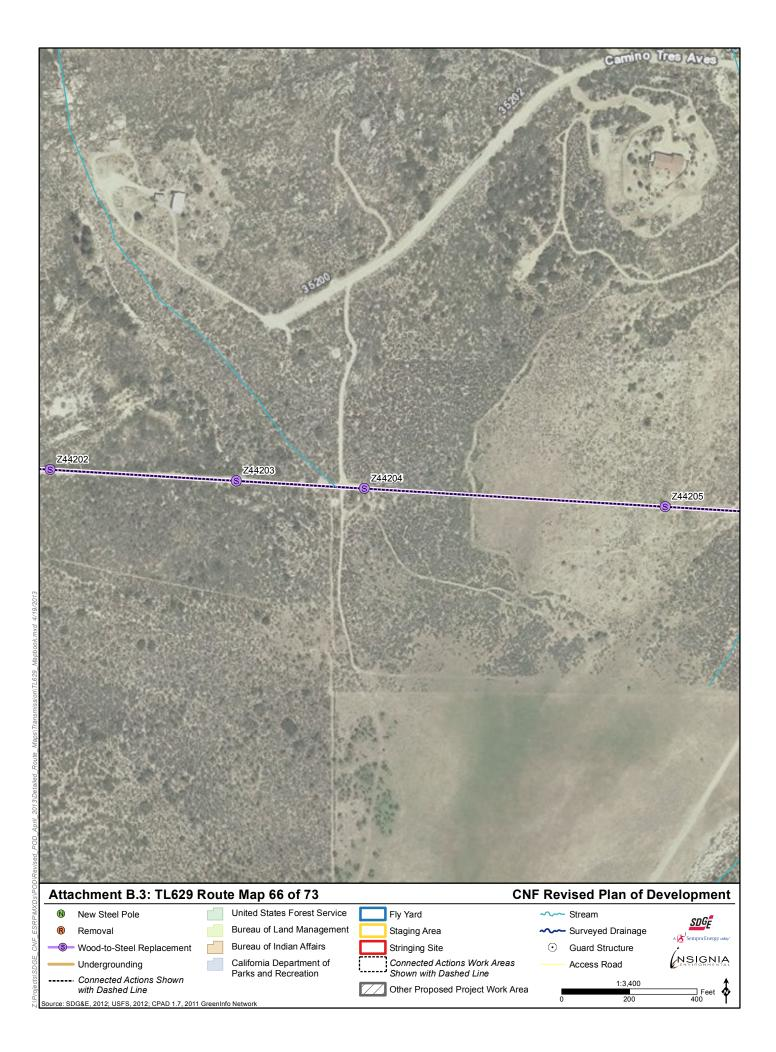
Feet 400

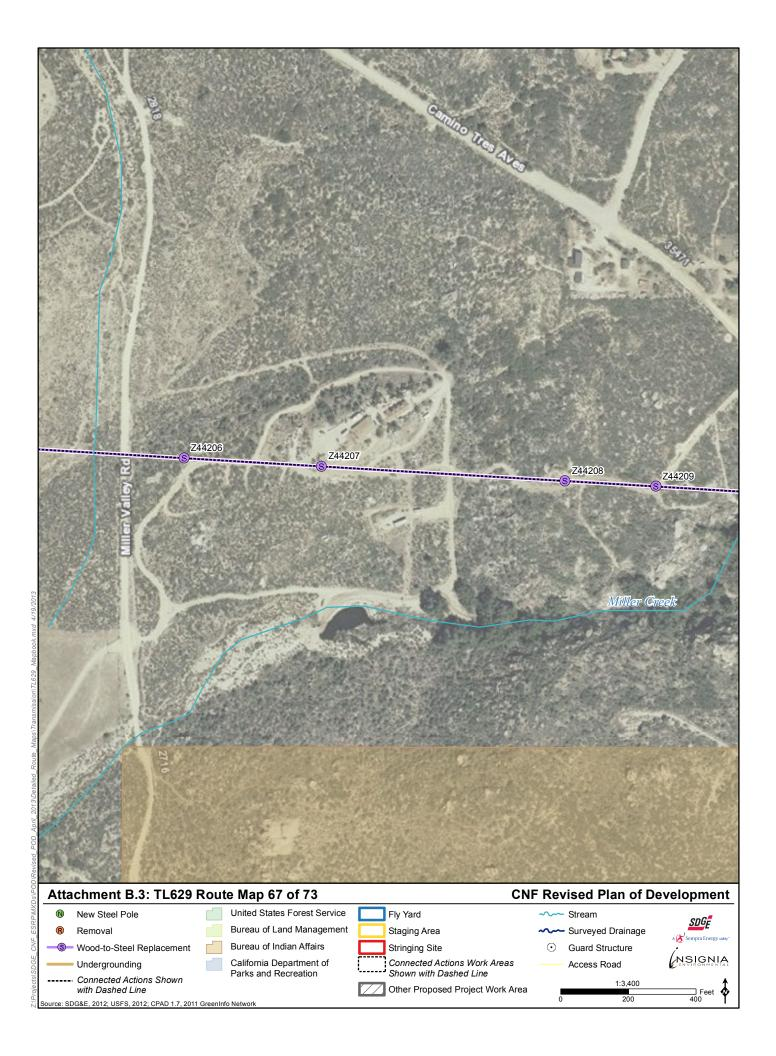
Parks and Recreation

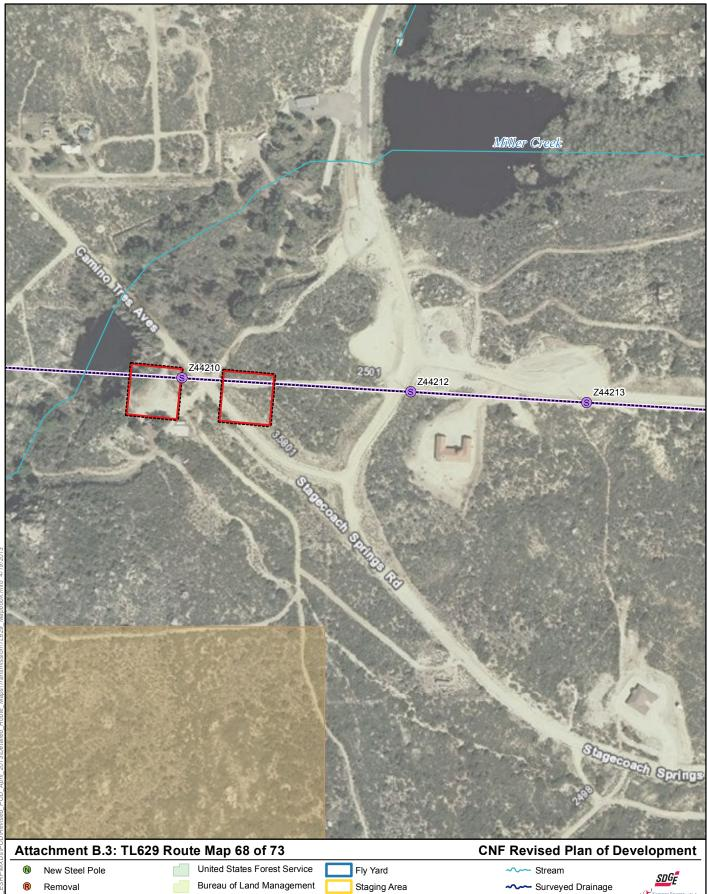
Connected Actions Shown with Dashed Line

				Z44197
Attachment B.3: TL629 Rout	te Map 64 of 73	CN	F Revised Plan of De	evelopment
New Steel Pole	United States Forest Service	Fly Yard	Stream	
Removal	Bureau of Land Management	Staging Area	Stream Surveyed Drainage	SDGE
	Bureau of Indian Affairs	Stringing Site	 Guard Structure 	A Sempra Energy utility"
	California Department of	Connected Actions Work Areas	Guard Structure Access Road	
Undergrounding Connected Actions Shown	Parks and Recreation	Shown with Dashed Line		ENVIROÑMENTAL
with Dashed Line Source: SDG&E, 2012; USFS, 2012; CPAD 1.7, 2011 GreenIn	fo Network	Other Proposed Project Work Area	1:3,400 0 200	Feet \$









Stringing Site

Connected Actions Work Areas Shown with Dashed Line

Other Proposed Project Work Area

 \odot

Guard Structure

Access Road

1:3,400

200

A 🎸 Sempra Energy 🖽

Feet 400

S

Connected Actions Shown with Dashed Line

Wood-to-Steel Replacement

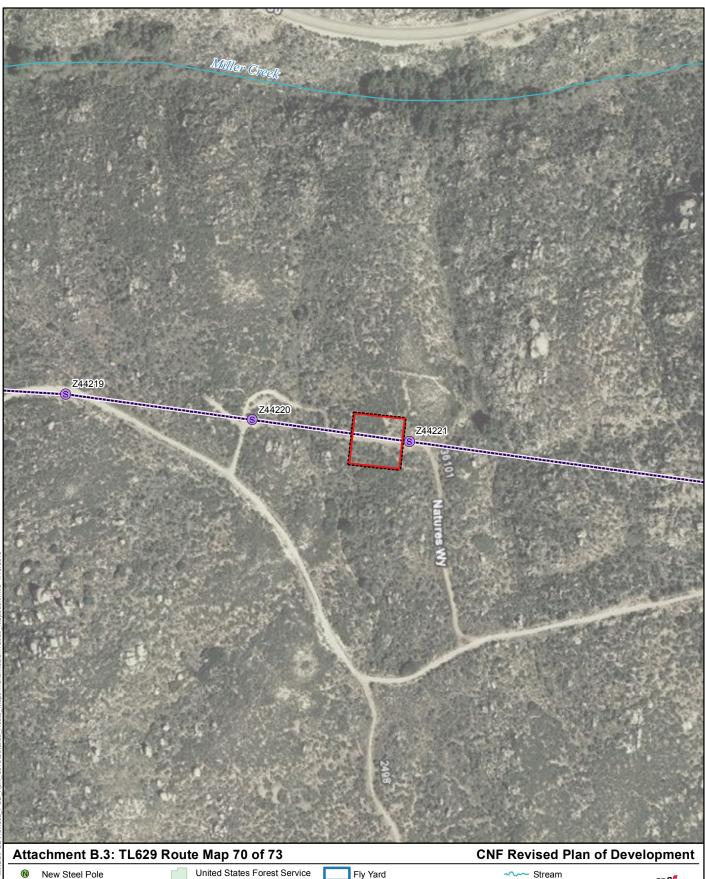
Undergrounding

Bureau of Indian Affairs

California Department of

Parks and Recreation





New Steel Pole Removal R

Wood-to-Steel Replacement

Undergrounding Connected Actions Shown

ce: SDG&E, 2012; USFS, 2012; CPAD 1.7, 2011 GreenInfo Network

Bureau of Indian Affairs California Department of Parks and Recreation

Bureau of Land Management

Fly Yard Staging Area Stringing Site

Connected Actions Work Areas Shown with Dashed Line

Other Proposed Project Work Area

----- Stream SDGE ----- Surveyed Drainage A 🎖 Sempra Energy 🖽 \odot Guard Structure Access Road 1:3,400 Feet 400

200

with Dashed Line



Connected Actions Shown with Dashed Line ce: SDG&E, 2012; USFS, 2012; CPAD 1.7, 2011 GreenInfo Network

Wood-to-Steel Replacement

Undergrounding

Bureau of Indian Affairs

California Department of

Parks and Recreation

Staging Area Stringing Site

Connected Actions Work Areas Shown with Dashed Line

Other Proposed Project Work Area

- Surveyed Drainage ه 🔏 Sempra Energy ما \odot Guard Structure Access Road 1:3,400 Feet 400

200



a	A PART OF
\tta	chment B.3: TL629
	New Steel Pole
R	Removal
S	Wood-to-Steel Replacement
	Undergrounding
	Connected Actions Shown with Dashed Line

Bureau of Land Management
Bureau of Indian Affairs
California Department of Parks and Recreation

	Fly Yard
t	Staging Area
	Stringing Site
	Connected A





1:3,400

200

ō

Feet 400

Connected Actions Shown

rce: SDG&E, 2012; USFS, 2012; CPAD 1.7, 2011 GreenInfo Network

with Dashed Line